

ince our formation in 1966, the RVCA has worked with our municipal partners to deliver programs and services that protect the Rideau watershed for the benefit of everyone. Our goal is to ensure actions upstream don't have detrimental impacts downstream.

Municipalities understand that it takes a healthy watershed to support local economies, protect public health, reduce flooding, droughts and erosion and make communities resilient to climate change. In 2020, we continue on this path as we work to conserve our shared watershed and ensure our future.

Our Legislative Mandate

To provide programs and services designed to further the conservation, restoration, development and management of natural resources in the Rideau watershed (Conservation Authorities Act).

Our Vision

A thriving watershed with clean abundant water, natural shorelines, rich forests and wetlands, diverse habitats and sustainable land use that is valued and protected by all.

Our Mission

To understand, manage, protect, restore and enhance the Rideau watershed through science, stewardship, education, policy and leadership.

Our Priorities

Our Strategic Plan outlines a number of key priorities. Some are now complete, while others will be achieved this year and are highlighted in our "Special for 2020" boxes.



2020 Budget

The RVCA's proposed budget for 2020 is \$10.74 million and will enable the RVCA to continue making progress on a number of important priorities. This budget is a small decrease from last year's budget of \$10.76 million due in large part to fewer erosion control infrastructure projects being undertaken in 2020, offset by an increase in ice management costs.

Our proposed budget for 2020 can be broken down into three main expenditures:

- 9 percent for Rideau River Ice Management
- 5 percent for capital projects
- 86 percent for operations to deliver all programs and services

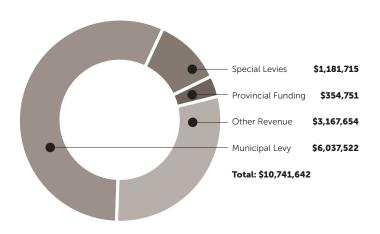
Expenditures

- Staff time has been reallocated among programs and departments for 2020 to support the completion of strategic priorities, better reflect program costs and better serve our municipalities and watershed residents
- Reserve contributions for regularly occurring capital expenses have been included as recommended by our Auditor
- This budget continues to reflect our 2018 corporate restructuring which resulted in an overall reduction of 2 permanent staff FTEs
- Like our member municipalities, salary costs increase annually. While benefit and OMERS contribution rates as well as payroll taxes remained relatively steady over last year, grid movement is set at 2 percent for any staff still moving through their salary band. The RVCA also uses the Consumer Price Index as our economic adjustment figure. This year the figure was 1.9 percent but this budget has only accommodated an increase of 1.5 percent.

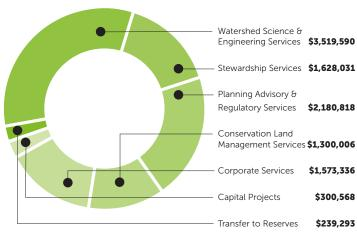
Revenues

- Annual provincial funding from the Ministry of Natural Resources and Forestry was cut by \$117,401 in 2019 which has been absorbed in this budget
- Other revenue streams such as program and user fees, fundraising and grants is increasing by 4.2% or \$418,865 from last year
- Special levies to the City of Ottawa will increase overall by \$371,156 to reflect increased costs for Rideau River Ice Management
- The municipal levy will increase by \$186,351. This is a 3.5 percent increase which equates to a 2 percent tax increase as 1.5 percent will come from new assessment growth in the watershed. This is in keeping with municipal budget direction in recent years.

Where does the money come from?



Where does the investment go?



Municipal Levy

Being a municipally-based organization, the foundation of our budget is the municipal levy. However, we are committed to minimizing pressure on the levy and for the sixth consecutive year, the RVCA has kept its municipal levy increase to a two percent tax increase by reducing costs, finding efficiencies and maximizing other revenue sources. While the levy remains the foundation of our budget, other sources make up nearly half our revenue. This means that for every dollar invested through the municipal levy, the RVCA is able to double that investment to deliver a variety of programs and services in the Rideau watershed. Our other revenue sources include:

- Charging fees for education programs, conservation areas, permits and planning comments
- Getting grants for special projects, students and interns

- Fundraising through our Foundation
- Special levies for specific projects that benefit a particular municipality
- Joint programming and staff sharing with neighbouring conservation authorities
- Landowner contributions for services they receive

Municipal Levy Apportionment

Based on assessment value, the City of Ottawa will pay almost 91 percent of RVCA's levy in 2020. This amounts to \$5.49 million leaving our other 17 municipalities to share the remaining \$547,411. Levy costs for these municipalities range from \$1,600 to \$99,975 depending on their assessment.


RVCA Services

Serving our Municipalities and Residents

RVCA staff work closely with municipal staff because our work is so interconnected. In fact, it's hard to find a municipal service that our programs don't support either directly or indirectly! For example, our work supports municipal development review, emergency management, water and sewage services, tourism and recreation and of course economic development. And the benefit of a conservation authority is that these programs are delivered consistently across the watershed at a fraction of the cost because our staff are shared among 18 municipalities and sometimes neighbouring Conservation Authorities. This saves money and avoids duplication. RVCA's programs also serve a wide range of public interests and needs benefiting local watershed residents from lake country to agricultural areas to urban communities.

Through the RVCA, municipalities and residents have access to expert staff who develop a strong understanding of our local watershed and share their knowledge, expertise and skills with our partners. In the following pages, you will find information about all of RVCA's programs and services organized into five key areas:

- 1. Watershed Science and Engineering Services
- 2. Planning Advisory & Regulatory Services
- 3. Stewardship Services
- 4. Conservation Land Management Services
- 5. Corporate Services



Watershed Science & Engineering Services

RVCA collects, monitors and analyses watershed data to gain a better understand of natural hazards and the health of our watershed. This includes understanding local flood, erosion and slope stability hazards as well as the condition of local lakes and streams, forest and wetland cover as well as fish and aquatic communities. This knowledge enables RVCA, municipalities and other partners to make informed decisions about how best to manage our shared natural resources, protect people and property from natural hazards and tailor programs and services to meet the evolving needs of our watershed. This information and data is shared with municipalities, partners and the public through online tools, maps, reports, presentations and other accessible means.

Watershed Science and Engineering Services includes:

- Watershed Reporting
- Drinking Water Source Protection
- Surface Water Quality Monitoring
- Hydrometric Monitoring and Forecasting
- Flood and Hazard Mapping
- · Groundwater Monitoring
- Aquatic & Terrestrial Habitat Monitoring
- · Habitat and Wetland Restoration
- City Stream Watch
- Water, Flood and Erosion Control Structures

- · Enhance RVCA's monitoring network and modeling for flood forecasting and warning
- · Complete flood and hazard mapping on Bilberry Creek, Stevens Creek, Upper Jock River and Mosquito Creek
- · Deliver the City Stream Watch Program on Black Rapids, Sawmill Creek, Mud Creek and Cardinal Creek
- Incorporate Watershed Watch water quality data into RVCA's centralized database (WISKI)
- Review RVCA's environmental monitoring efforts watershed-wide
- · Target poor water quality sites to better understand causes and develop mitigation plans
- Complete the Stillwater Creek Stabilization Project
- Conduct post-effectiveness monitoring on recent habitat creation and improvement projects at Jebbs Creek, Remic Rapids, Wolfe Lake, Scanlan Creek, Otter Lake and Otty Lake
- Work with the Province to update technical rules under the *Clean Water Act* and then revise local technical reports and source protection policies to reflect these changes



Watershed Science and Engineering Services includes:

Watershed Reporting

- Report on the health of the watershed through userfriendly, accessible analysis of the RVCA's extensive monitoring programs.
- Identify concerns, trends and priority areas for action at both a subwatershed and catchment scale.
- Engage with municipalities, watershed residents, NGOs and government agencies to focus watershed management actions where they are needed most.

Drinking Water Source Protection

- Administer the province's Drinking Water Source Protection Program under the Clean Water Act in the Mississippi and Rideau watersheds.
- Help protect present and future sources of municipal drinking water from contamination and overuse.
- Work with municipalities, provincial ministries, property owners, businesses, health units and others to implement source protection policies.

Surface Water Quality Monitoring

- Provide a consistent baseline dataset that can give a general indication of water quality in the watershed.
- Assess the contribution of tributary streams to loadings in the Rideau River and upper watershed lakes.
- Monitor ambient water quality conditions at locations on major tributary streams and watershed lakes.
- Involve local lake residents in monitoring to increase the extent of monitoring activities and provide training to develop consistent methods to ensure data integrity.
- Sample bottom dwelling bugs (benthic invertebrates) to determine water quality and habitat conditions using a biological method which compliments water chemistry sampling programs.

Hydrometric Monitoring and Forecasting

- Collect, manage, analyze and disseminate data and information about the abundance or scarcity of surface water resources within the watershed.
- · Issue flood and drought advisories and warnings as needed.
- Expand data availability through the RVCA website.

Flood and Hazard Mapping

- Study and map hazard lands as defined by the MNRF such as floodplain, steep slopes and unstable soils for effective administration and enforcement of regulations under Section 28 of the Conservation Authorities Act.
- Support municipalities with up-to-date mapping of hazard

- lands for Official Plan and Zoning By-law schedules.
- Refine RVCA's numerical watershed modeling system for use in floodplain hydrology and hydraulic analyses for ungauged watersheds and for investigating the potential impacts of land use and climate change on a watershed scale.

Groundwater Monitoring

- Monitor groundwater conditions as part of the Provincial Groundwater Monitoring Network.
- Collect data from 16 groundwater monitoring wells at 13 different locations.
- House and share hydrogeological information with watershed partners.



Aquatic & Terrestrial Habitat Monitoring

- Collect information on the physical and biological attributes of surveyed creeks and streams (habitat surveys, fish sampling, thermal regime) through the Stream Characterization program.
- Inventory detailed land cover information to help facilitate land use planning and regulations, ecosystem management and conservation objectives for the RVCA and member municipalities.
- Collect field survey information to assist landowners and municipalities when attempting to understand flooding issues as a result of beaver dam activity.
- Collect information on headwater drainage features through a rapid assessment method characterizing the amount of water, sediment transport, and storage capacity within headwater drainage features.
- Undertake Ontario Stream Assessment Protocol at special Habitat Restoration project sites as a tool for post effective monitoring.

Habitat and Wetland Restoration

- Create, restore and/or enhance fish and wildlife habitats in the watershed.
- Use watershed monitoring data to identify opportunities and at-risk areas.

- Partner with like-minded organizations to secure funds and complete restoration work.
- Conduct post-construction monitoring for five years to measure project success.

City Stream Watch

- Monitor, record and report on the health of 25 creeks and streams within the City of Ottawa.
- Gather information using a robust network of trained volunteers.
- Collect information about the physical and biological characteristics of creeks and streams following rigorous protocol.
- Use data to guide rehabilitation and enhancement projects.

Water, Flood and Erosion Control Structures

- Operate and maintain water, flood and erosion control structures (berms, dams and weirs).
- Determine whether to maintain, rehabilitate or decommission existing structures.
- Work with municipalities interested in constructing or replacing structures to alleviate flooding or erosion concerns.





Planning Advisory & Regulatory Services

RVCA plays a key role in development review to help municipalities and the province meet their legislative responsibilities of providing safe drinking water, protecting people from natural hazards and protecting important natural features. Our role includes providing comments to municipalities on *Planning Act* applications and municipal planning documents; issuing permits for development in areas vulnerable to flooding, erosion or unstable slopes or near wetlands, shorelines or watercourses; issuing approvals for septic systems and reinspecting lakefront septic systems in some municipalities; and regulating activities near sources of municipal drinking water. Staff provide a comprehensive streamlined service to municipalities and applicants that brings together local watershed

knowledge and provincial policies to reduce municipal liability, avoid delays and unnecessary expenses for applicants, and create safe sustainable communities.

Planning Advisory & Regulatory Services include:

- Site-Specific Plan Review
- Non Site-Specific Plan Input
- Section 28 Regulations
- Septic Approvals
- Septic Re-Inspection
- Source Water Regulations

- Update Planning MOUs with Lanark County and the United Counties of Leeds and Grenville
- Prepare policies for site-specific and non-site specific plan review
- Update policies for the administration of Section 28 of the Conservation Authorities Act
- Enhance follow-up monitoring to ensure compliance with Section 28 permit conditions
- Continue to promote septic approval and septic re-inspection services to municipalities
- · Work with municipalities to further streamline development review and improve client service
- Implement annual reporting on RVCA's compliance with timelines to process permits and provide planning comments to municipalities



Planning Advisory & Regulatory Services include:

Site-Specific Plan Review

- Review planning applications on behalf of the Province and municipalities.
- Provide comments to municipalities on natural hazards (floodplains, steep slopes, unstable soils), natural heritage (wetlands, significant woodlands, significant valley lands) and surface and ground water quality and quantity.
- Staff work closely with applicants to discuss concerns and alternatives and prepare recommendations to the municipal approval authority.
- RVCA's review and recommendations brings local watershed science, provincial policies and guidelines, and individual municipality needs together to ensure sustainable development.

Non Site-Specific Plan Input

- Provide input to municipalities on official plans, comprehensive zoning by-laws, environmental assessments and other special studies in an effort to identify natural hazards and protect and enhance surface and groundwater quality and quantity, wetlands and other natural features.
- Participate on technical advisory committees that oversee the preparation of master servicing studies, community design plans, subwatershed studies and environmental management plans.
- Sharing watershed knowledge and expertise with municipalities through these processes helps build sustainable communities.

Section 28 Regulations

- Regulate development, interference with wetlands and alterations to shorelines and watercourses as mandated by the Conservation Authorities Act.
- Mapping is prepared to show where development is regulated including hazard lands such as floodplains, steep slopes and unstable soils.
- Staff work closely with property owners to guide them through the permitting process and encourage preconsultation to avoid unnecessary costs and delays.
- Staff also work with property owners to resolve issues of non-compliance and violations outside of the legal system wherever possible.

Septic Approvals

- Provide full review and approval services for private septic systems under Part 8 of the *Ontario Building Code*.
- This service is available to interested municipalities and is currently provided in the City of Ottawa and Tay Valley Township in partnership with our neighbouring Conservation Authorities.
- Staff work closely with local septic designers and installers as well as property owners when delivering this service.

Septic Re-Inspection

- Provide mandatory and discretionary inspection programs for existing private septic systems under the Ontario Building Code.
- This service is available to interested municipalities and is currently provided in the Township of Central Frontenac, Township of North Frontenac, Township of Rideau Lakes and Tay Valley Township.
- Staff work closely with property owners, lake associations and other local partners when delivering this service.

Source Water Regulations

- Act as Risk Management Inspectors and Officials on behalf of 12 municipalities in the Mississippi and Rideau watersheds.
 This service implements policies in the Mississippi-Rideau
 Source Protection Plan under Part IV of the Clean Water Act.
- Screen development applications within vulnerable drinking water areas on behalf of municipalities.



Stewardship Services

RVCA provides technical and financial support to landowners and other partners to help them undertake projects on private and public property that will improve watershed health. Projects include tree planting, naturalizing shorelines, managing runoff, enhancing habitat and upgrading wells and septic systems. Staff work closely with private landowners, municipalities, lake associations, NGOs, community groups, businesses, government agencies and the public to complete these important onthe-ground projects. Information from RVCA's science and monitoring programs help target areas and projects that provide the most benefit. Completing landowner stewardship projects across the watershed helps improve water quality, increase forest

and wetland cover, reduce flooding and erosion and increase climate change resiliency.

Stewardship Services includes:

- Tree Planting
- Butternut Recovery
- Rural Clean Water
- Shoreline Naturalization
- Beaver Management
- Ontario Rural Wastewater Centre

- Complete thinning of conservation area plantations
- Explore forest certification on RVCA properties
- · Complete a tree planting compensation project for Hydro Ottawa along the Jock River
- Assist with the Bilberry Creek Shoreline Restoration Project
- Target shoreline naturalization projects in the Tay and Lower Rideau subwatersheds
- Continue to promote small-scale runoff reduction projects, invasive species management and pollinator/wildlife habitat enhancement
- Complete planting projects on Mosquito Creek in partnership with the Riverside South Community Association
- Work with member municipalities to promote and implement shoreline buffer conditions as part of site plan control



Stewardship Services includes:

Tree Planting

- Deliver a quality, full-service tree planting program to rural landowners that plants 200,000 trees a year on private land.
- Provide significant cost subsidies through external funding.
- Provide technical advice on woodlot management and best practices for landowners
- Review Conservation Areas coniferous plantations for thinning opportunities and potential revenue generation.

Butternut Recovery

- Help repopulate the endangered butternut tree through the development of healthy, disease-tolerant seedlings.
- Locate healthy, disease-tolerant butternuts on private lands.
- Collect seeds to grow seedlings for distribution to landowners free of charge.

Rural Clean Water

- Provide financial and technical assistance to farmers and rural landowners undertaking projects to protect and improve water quality in the watershed.
- Address erosion control and reduce the amount of nutrients, bacteria and microorganisms entering groundwater and surface water.
- Provide financial support through cost-share grants.
- Promote and support best management practices that address both surface and groundwater issues.

Shoreline Naturalization


- Increase the amount of natural shoreline cover across the watershed.
- Provide a simple and affordable option for landowners to complete naturalization projects on their shoreline by providing free advisory site visits, customized planting plans, subsidized native trees and shrubs, project management and monitoring and assistance with planting installation.
- Work closely with municipalities, Parks Canada and RVCA regulatory staff to facilitate planting requirements for planning and permit applications when needed.
- Fundraise for special large-scale projects and stewardship targeting.

Beaver Management

- Track nuisance beaver calls, distribute beaver management information to landowners and municipalities and assist with advice on managing beavers and dams
- In certain circumstances, provide monitoring and coordinate trapping and dam breaching for municipalities addressing wide-spread beaver activity causing flood damage.

Ontario Rural Wastewater Centre

- Develop and teach courses for septic installers, designers and regulators looking to advance their knowledge of design, inspection, and repairing on-site systems.
- Ensure best practices, technology and innovations are being used across the industry.
- Manage and maintain a demonstration site at Baxter Conservation Area that provides hands-on learning through displays of a wide variety of wastewater treatment technologies.



Conservation Land Management Services

RVCA accepts land donations to protect valuable features like forests, wetlands and shorelines in perpetuity. Staff manage these properties so natural features are left to perform natural functions like slowing runoff, filtering pollutants, reducing flooding and erosion and providing habitat. Some properties are developed into public conservation areas to encourage residents to spend time outdoors and develop an appreciation for nature. Two conservation areas also offer outdoor education programs to get children outside and teach them about the importance of our natural environment and the need to protect it for future

generations. RVCA's conservation areas are valued by local communities and municipalities as they provide affordable recreation, tourism and education for local residents and visitors.

Conservation Land Management Services includes:

- Conservation Lands
- Conservation Areas
- · Outdoor Education

- Update Foley Mountain Conservation Area's Management Plan
- Complete Natural Areas Management Plans for recently acquired lands
- · Revitalize the pond at Perth Wildlife Reserve as a Species at Risk compensation project
- · Work with Ducks Unlimited to install a new flood control structure and culvert at Mica Mines
- · Work with local partners to enhance the Hutton Creek Marsh upstream of the Motts Mills Conservation Area
- Improve parking at Chapman Mills Conservation Area, renovate picnic shelter at Portland Bay Conservation Area and replace culverts at Baxter Conservation Area
- Continue fundraising campaign to improve boardwalks and accessibility at Baxter Conservation Area and complete interim repairs to the boardwalk bridge
- Expand RVCA's Forest School program



Conservation Land Management Services include:

Conservation Lands


- Accept land donations to protect high-quality natural areas in perpetuity for their invaluable environmental and ecological services and public benefits.
- Manage 59 properties (3,000+ hectares) of critical green infrastructure.
- Develop management plans for each property to ensure strategic land use planning and efficient use of resources.

Conservation Areas

- Welcome more than 200,000 visitors annually to 11 public conservation areas.
- Provide nature-based recreation and visitor experiences through trails, picnic shelters, beaches, boat launches, docks and lookout points.
- Connect people to nature and ensure people of all backgrounds, abilities and circumstances can access natural areas and the Rideau River system.

Outdoor Education

- Deliver high quality, curriculum-based education programs, day camps and group programs that promote the values of conservation and environmental stewardship.
- Maintain quality facilities and interpretive centres at Baxter and Foley Mountain Conservation Areas where these programs and camps are offered.
- Incorporate new technology into education programs to enhance learning experiences.
- Encourage families and children to be active in outdoor play all-year-round.



Corporate Services

The RVCA is a public sector body committed to operating in an open, accountable and transparent manner. Working with all levels of government, residents, businesses and community partners the RVCA delivers programs and services that conserve, restore and responsibly manage land and water resources while balancing human, environmental and economic interests. As the needs of our watershed change, RVCA remains agile in the face of increasing growth pressure, fiscal constraints and climate change impacts. Through strategic planning, program reviews and consultation with partners and stakeholders, the

RVCA is focused on modernizing our programs to ensure they are effective and cost-efficient at meeting the current and future needs of our watershed.

Corporate Services includes:

- Management, Finance & Human Resources
- Communications and Outreach
- GIS and Information Management
- Rideau Valley Conservation Foundation

- Engage with the Province regarding changes to legislation and support the implementation of recommendations from the Special Flood Advisor
- Create an asset management plan
- Implement an information management strategy
- Prepare a records retention policy and schedule
- Develop an open data policy for GIS data
- Develop additional offline field collection data apps for staff
- Create client feedback surveys for additional programs
- Raise \$125,000 over three years for the Steve Simmering Conservation Land Endowment Fund which enables us to continue accepting land donations



Corporate Services includes:

Management, Finance & Human Resources

- Provide overall management of the RVCA through work planning, budgeting, financial reporting, policy development, issues management, municipal and government relations, partnership development, employee management and payroll.
- Serve the needs of the Board of Directors (training, meetings, agendas and minutes).
- Operate the RVCA efficiently, effectively and safely for staff and patrons while providing excellent customer service.

Communications and Outreach

- Increase awareness, knowledge, and understanding of RVCA services, programs and initiatives.
- Build effective relationships with municipal, provincial and federal levels of government as well as other stakeholders and partners.
- Maintain a positive, proactive relationship with watershed media to ensure a high level of accurate, comprehensive regional media coverage.
- Provide communication support through communication planning, media relations and plain language services.
- Distribute corporate information through annual reports, Around the Rideau newsletter, municipal information sheets, program brochures, displays, media releases, website, social media and public events/workshops.

GIS and Information Management

- Create and manage high-quality databases of watershed data and provide high-quality technical mapping to help staff make sound and informed watershed decisions.
- Support flood and hazard mapping studies, analysis and delineation as well as the development of catchment and subwatershed reports.
- Create tools to ensure the data is readily accessible to staff, consultants and the public.

Rideau Valley Conservation Foundation

- Support the RVCA in its conservation efforts by raising much-needed funds for conservation programs and services.
- Solicit donations from corporate and private donors, manage multiple special fundraising campaigns, apply for grants and administer compensation projects.
- Focus efforts on raising funds for land care, river care and conservation education.





Questions?

Sommer Casgrain-Robertson, General Manager Rideau Valley Conservation Authority 3889 Rideau Valley Drive, P.O. Box 599, Manotick, ON K4M 1A5 613-692-3571, ext. 1214 | sommer.casgrain-robertson@rvca.ca