

- Parcel Assesment
- Lot
- Area of Reduced Flood Risk
- Vulnerable Structures
- Flood Roads _
- Flood Extent
- Flood Depth
- 0 0.15 0.15 - 0.3 0.3 - 0.5 0.5 - 0.75 0.75 - 1 1 - 1.5 1.5 - 2 2 - 3

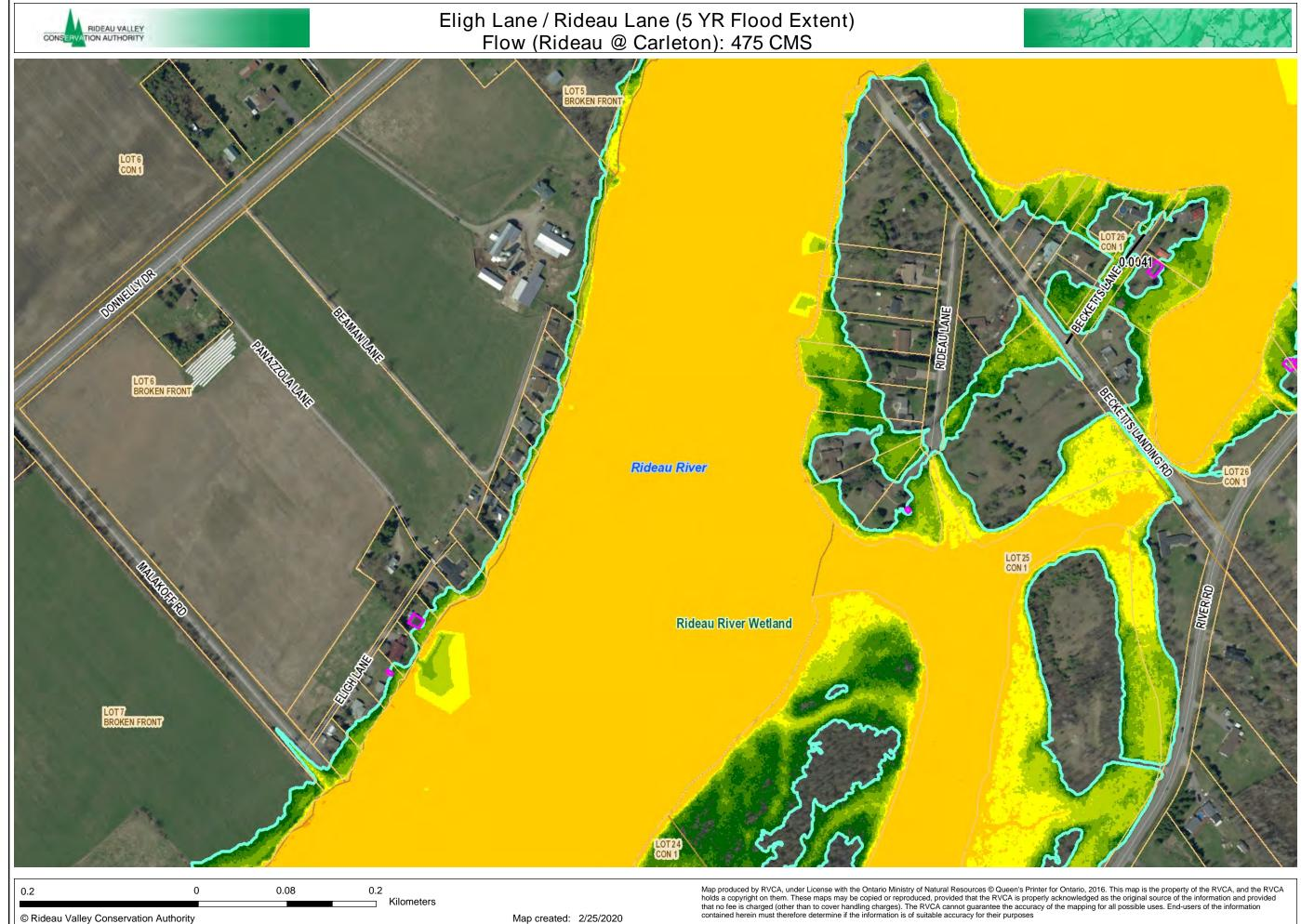
>3

Notes

Parcel data is owned by Teranet Enterprises Inc and its suppliers. All rights reserved. May not be reproduced without permission.



1: 3,192

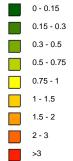


Parcel - Assesment

Lot

- Area of Reduced Flood Risk
- Vulnerable Structures
- Max Flood Depth Roads
- Flood Roads _
- Flood Extent
- Safe Access
- greater than 30cm
- less than 30cm

Flood Depth



Notes

Parcel data is owned by Teranet Enterprises Inc and its suppliers. All rights reserved. May not be reproduced without permission.



1: 3,192

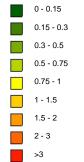


Map created: 2/25/2020

Legend

- Parcel Assesment
- Lot
- Area of Reduced Flood Risk
- Vulnerable Structures
- Flood Roads _
- Flood Extent
- Safe Access
- greater than 30cm
- less than 30cm

Flood Depth

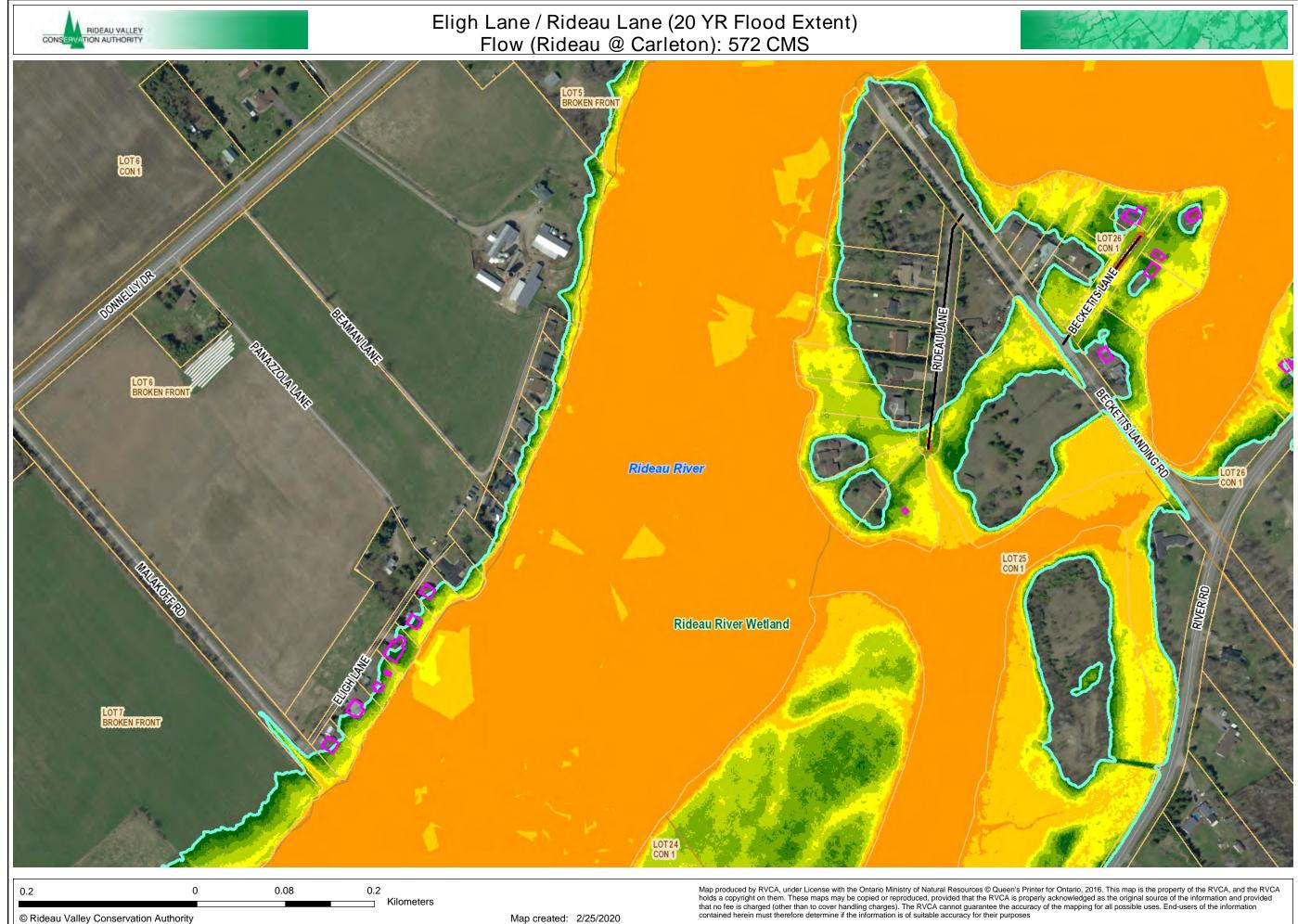


Notes

Parcel data is owned by Teranet Enterprises Inc and its suppliers. All rights reserved. May not be reproduced without permission.




1: 3,192



- Parcel Assesment
- Lot
- Area of Reduced Flood Risk
- Vulnerable Structures
- Flood Roads _
- Flood Extent
- Safe Access
- greater than 30cm
- less than 30cm

Flood Depth

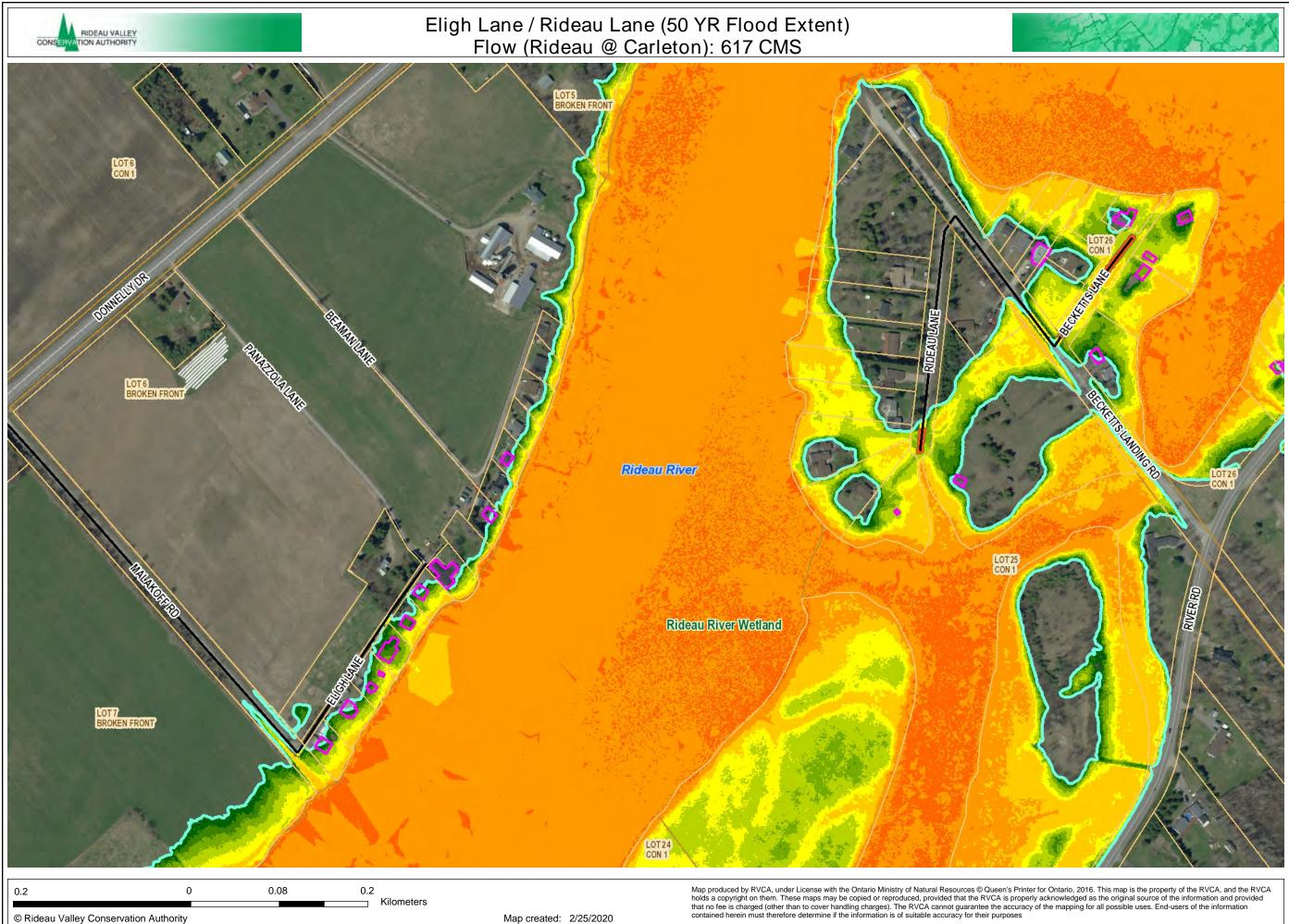


Notes

Parcel data is owned by Teranet Enterprises Inc and its suppliers. All rights reserved. May not be reproduced without permission.




1: 3,192



- Parcel Assesment
- Lot
- Area of Reduced Flood Risk
- Vulnerable Structures
- _ Flood Roads
- Flood Extent
- Safe Access
- greater than 30cm
- less than 30cm

Flood Depth

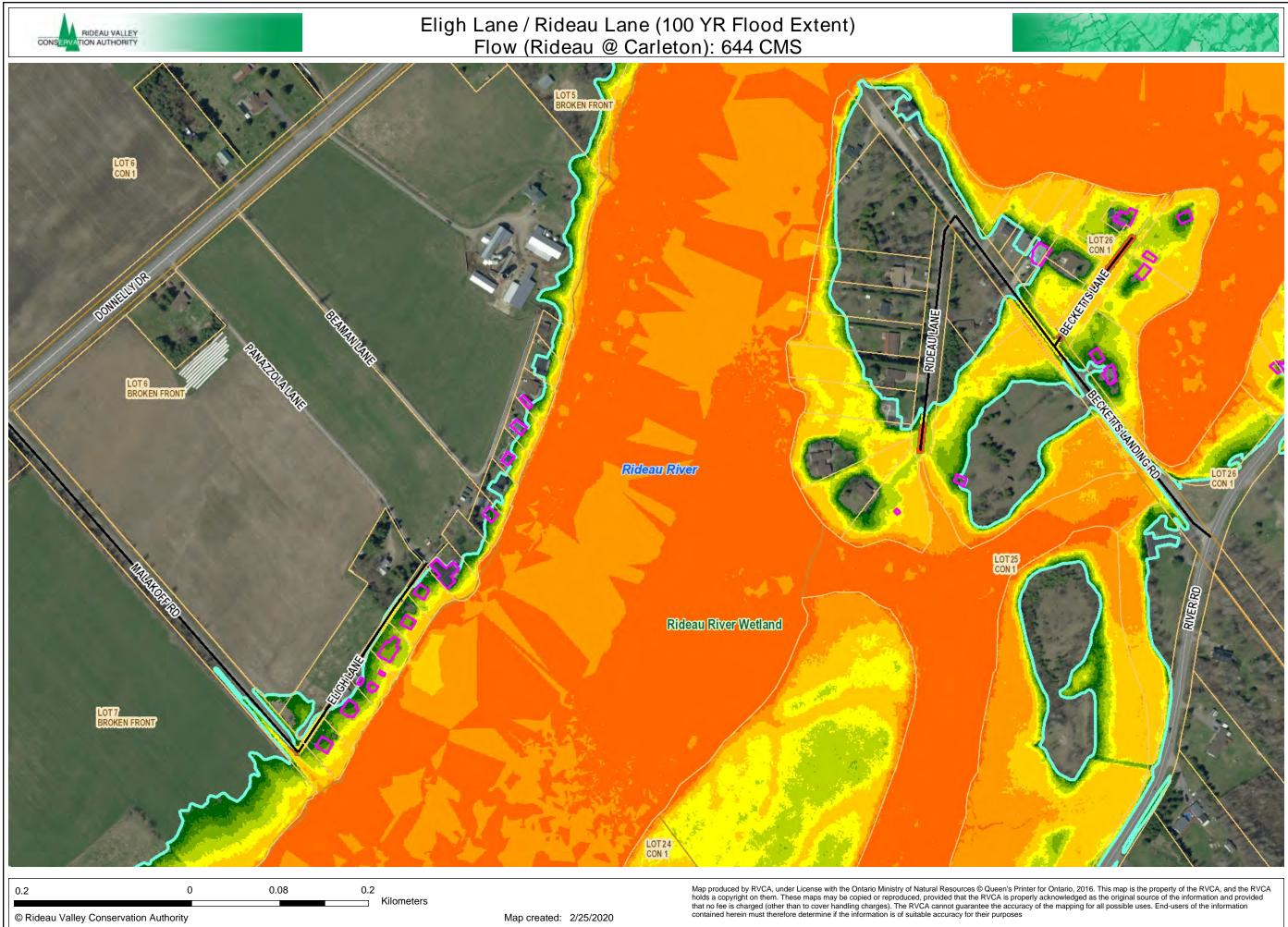


Notes

Parcel data is owned by Teranet Enterprises Inc and its suppliers. All rights reserved. May not be reproduced without permission.




1: 3,192



- Parcel Assesment
- Lot
- Area of Reduced Flood Risk
- Vulnerable Structures
- Flood Roads _
- Flood Extent
- Safe Access
- greater than 30cm
- less than 30cm

Flood Depth



Notes

Parcel data is owned by Teranet Enterprises Inc and its suppliers. All rights reserved. May not be reproduced without permission.



1: 3,192